### NO. 19-071

### A BYLAW OF THE CITY OF VICTORIA

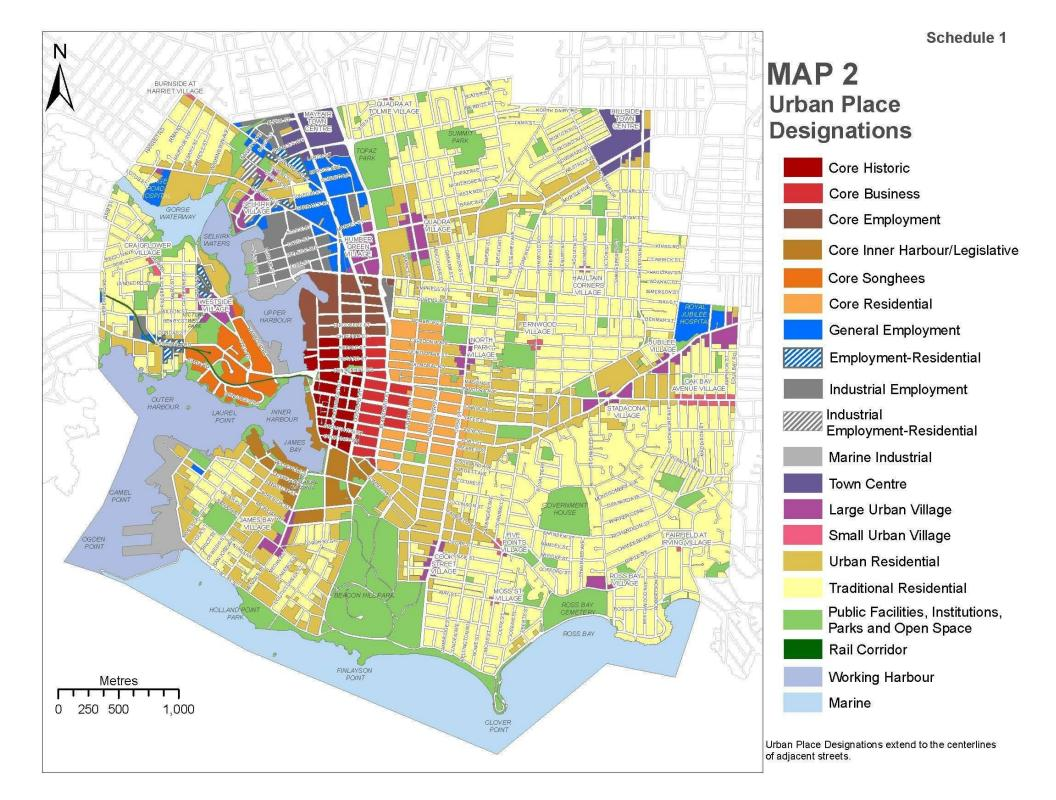
The purpose of this Bylaw is to amend the Official Community Plan to change the urban place designation for 2566, 2570 & 2580 Fifth Street from Urban Residential to Large Urban Village.

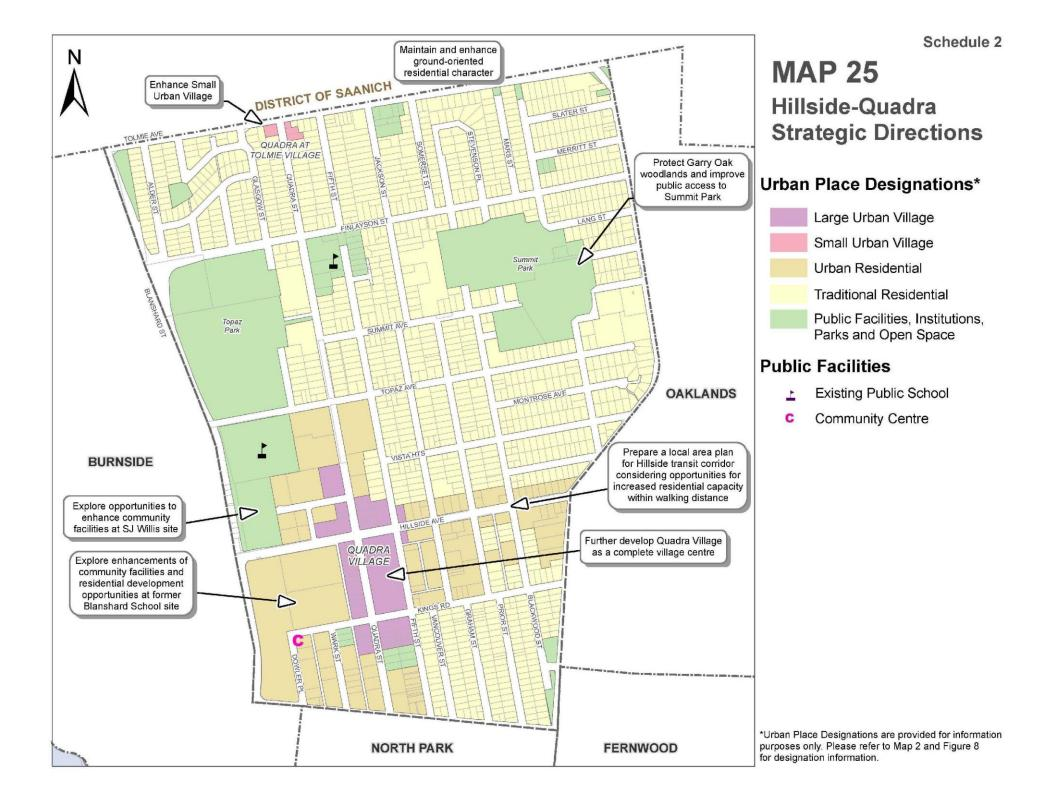
Under its statutory powers, including Division 4 of the *Local Government Act*, the Council of the Corporation of the City of Victoria, in an open meeting assembled, enacts the following provisions:

- 1 This Bylaw may be cited as the "OFFICIAL COMMUNITY PLAN BYLAW, 2012, AMENDMENT BYLAW (NO. 32)".
- 2 Bylaw No. 12-013, the Official Community Plan Bylaw, 2012, is amended as follows in Schedule "A":
  - in Section 6 Land Management and Development, by repealing Map 2 and replacing it with the Map 2 Urban Place Designations, attached to this Bylaw as Schedule 1;
  - (b) in Section 21 Neighbourhood Directions, by repealing Map 25 Hillside-Quadra Strategic Directions and replacing it with the Map 25 attached to this Bylaw as Schedule 2;
  - in Appendix A Development Permit Areas and Heritage Conservation Areas, by repealing Map 32 and replacing it with the Map 32 attached to this Bylaw as Schedule 3;
  - (d) in Appendix A Development Permit Areas and Heritage Conservation Areas, by repealing Map 39 and replacing it with the Map 39 attached to this Bylaw as Schedule 4.
  - (e) in Appendix A Development Permit Areas and Heritage Conservation Areas, by repealing Map 47 and replacing it with the Map 47 attached to this Bylaw as Schedule 5.

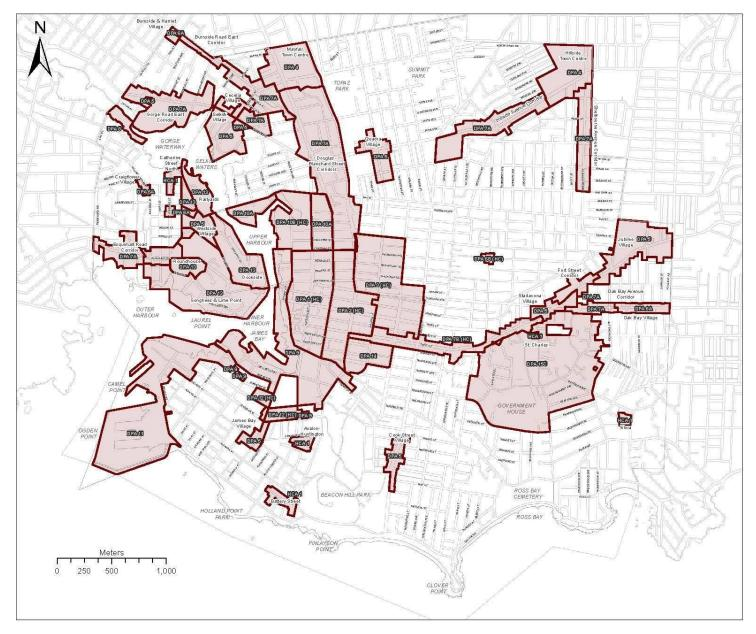
READ A FIRST TIME the	day of	2019
READ A SECOND TIME the	day of	2019
Public hearing held on the	day of	2019
READ A THIRD TIME the	day of	2019
ADOPTED on the	day of	2019

CITY CLERK





### Map 32: Composite Map of Development Permit Areas and Heritage Conservation Areas



# **MAP 32**

### COMPOSITE MAP OF DEVELOPMENT PERMIT AREAS AND HERITAGE CONSERVATION AREAS

DPA 1 (HC): Core Historic DPA 2 (HC): Core Business DPA 3 (HC): Core Mixed-Use Residential DPA 4: Town Centres DPA 5: Large Urban Villages DPA 6A: Small Urban Villages DPA 6B (HC): Small Urban Villages Heritage DPA 7A: Corridors DPA 7B (HC): Corridors Heritage DPA 8: Victoria Arm Gorge Waterway DPA 9 (HC): Inner Harbour DPA 10A: Rock Bay DPA 10B (HC): Rock Bay Heritage DPA 11: James Bay and Outer Harbour DPA 12 (HC): Legislative Precinct DPA 13: Core Songhees DPA 14: Cathedral Hill Precinct HCA 1: Traditional Residential DPA 15C: Intensive Residential Rockland See Map 32A for the following Intensive Residential Development Permit Areas: DPA 15F: Intensive Residential - Attached Residential Development

The following designations apply to all areas within the City of Victoria and are not shown on this map:

DPA 15A: Intensive Residential Small Lot

DPA 15B: Intensive Residential Panhandle Lot

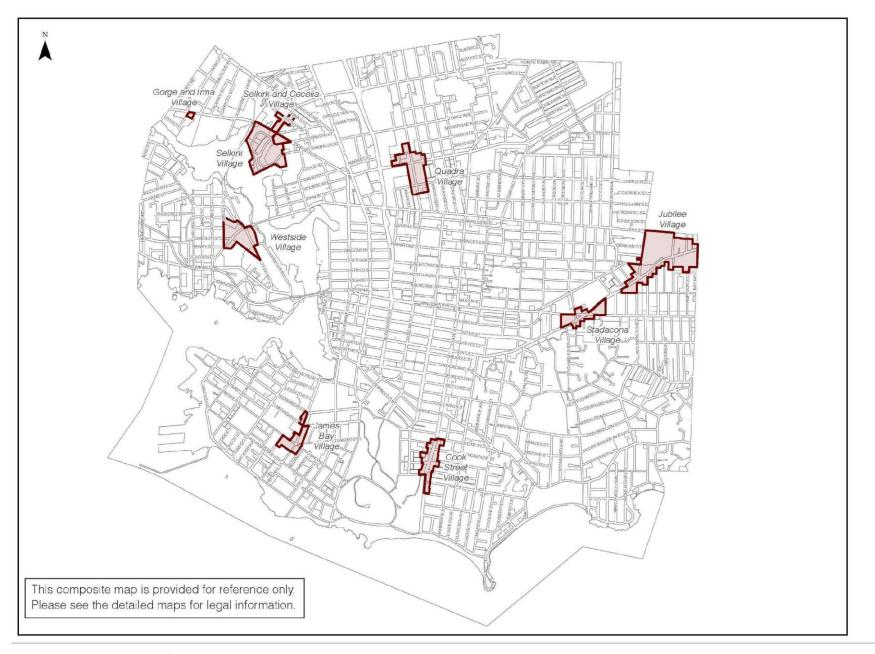
DPA 15D: Intensive Residential Duplex

DPA 15E: Intensive Residential Garden Suites

DPA 16: General Form and Character

This composite map is provided for reference only. Please see the map and provisions for each designated DPA and HCA for legal information.

### Map 39: DPA 5: Large Urban Villages



## Map 47: DPA 5: Large Urban Villages - Quadra Village

