Development Permit with Variances Application 701 Tyee Road (The Railyards)





Aerial Plan





Context – View North





Context – View East





Context – Views South



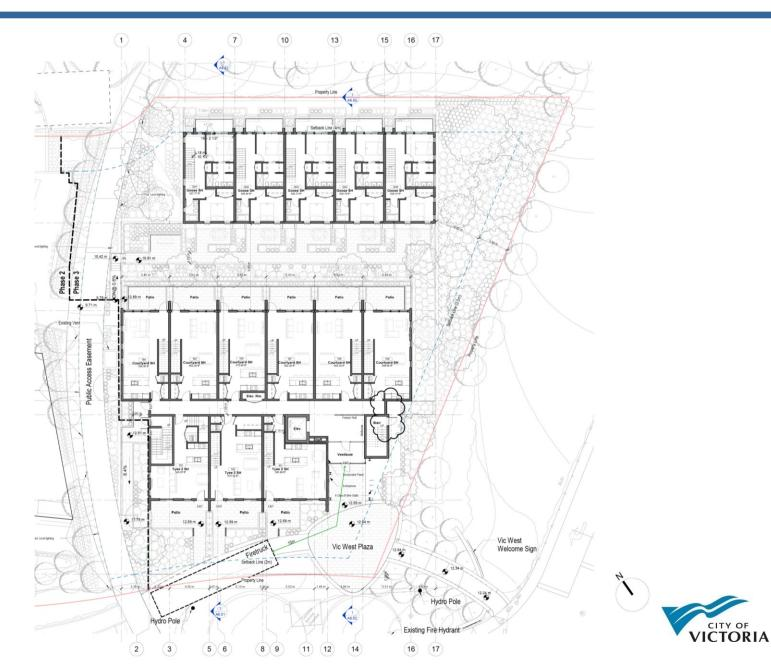


Context – View West

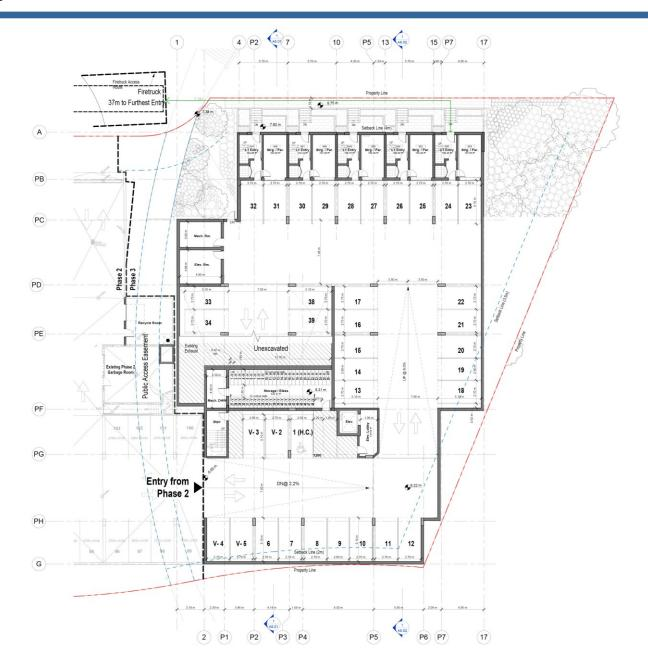




Site Plan



Underground Parkade





South Elevation (Bay Street)





West Elevation (Tyee Road)









West Elevation

























Landscape Plan



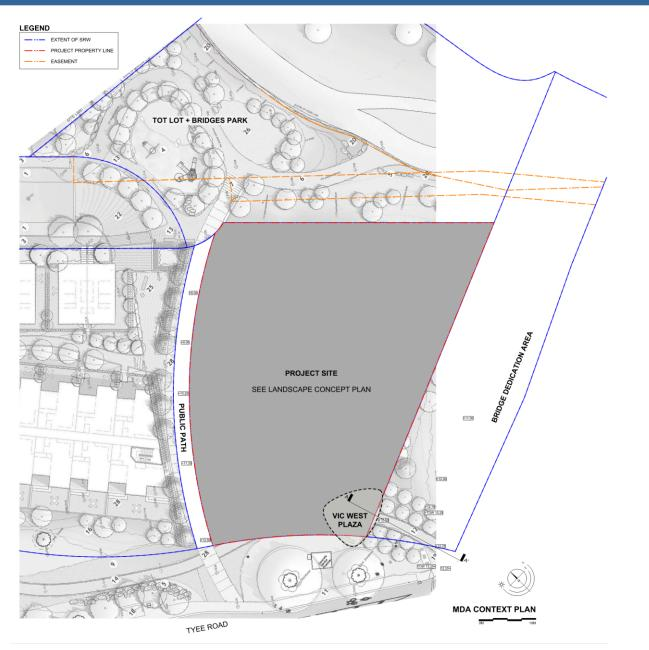


Rendering/Aerial Perspective





Amenities





Questions



