

ACTIONIA


BOS COOK Street

RICHARDSON ST. 1136

BOS COOK Street

Cook

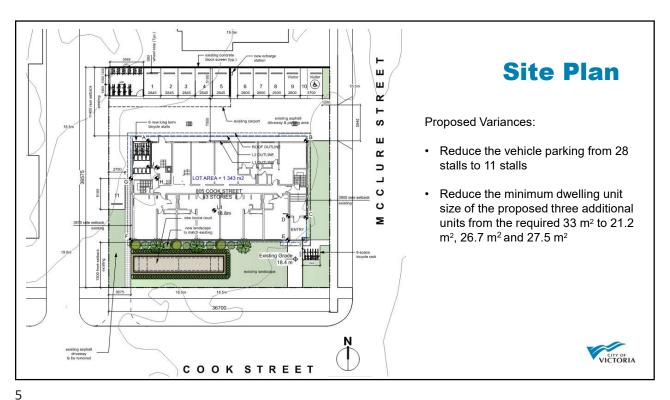
2



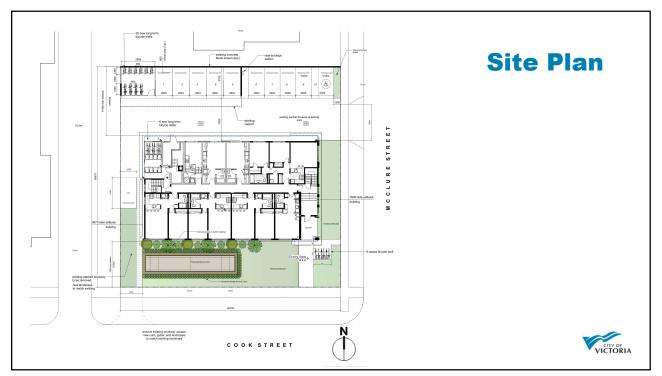
N **MAP 21 Policy** HARRIS GREEN FERNWOOD Fairfield Context Neighbourhood ROCKLAND **Urban Place Designations*** Core Residential Large Urban Village Small Urban Village Urban Residential Traditional Residential Public Facilities, Institutions, Parks and Open Space Marine **Public Facilities** ≟ Existing Public School C Community Centre Develop a local area plan for Cook Street Village S Seniors Centre Enhance pathways and public realm on Dallas Rd. Explore creation of a Heritage
Conservation Area for South
Cook Street and Dallas Road *Urban Place Designations are provided for information purposes only. Please refer to Map 2 and Figure 8 for designation information.

Э

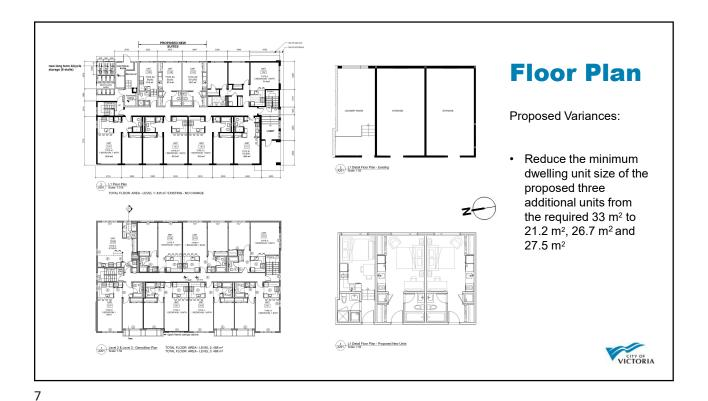
4



_



6



I I **Elevations** 2 East Elevation A301 Scale: 1:100 South Elevation (McClure Street)
Scale: 1:100 I -- D is to the same of 4 West Elevation (Cook Street) 8cele: 1:100 3 North Elevation A301 Scale: 1:100

8

S Section

S Section 1:100