CITY OF VICTORIA | Sustainable Planning & Community Development

Rezoning & Development Permit with Variances Application

For 1055 Alston Street



RAYNOR AV REGATTA 1035 945-977

Aerial Photo





Subject Property











Neighbouring Properties









MAP 31 Victoria West Neighbourhood

Urban Place Designations*

OCP

Designation

Core Songhees

General Employment

Marine Industrial

Large Urban Village

Small Urban Village

Urban Residential

Traditional Residential

Public Facilities, Institutions, Parks and Open Space

Rail Corridor

Working Harbour

Marine

Employment-Residential

Industrial Employment

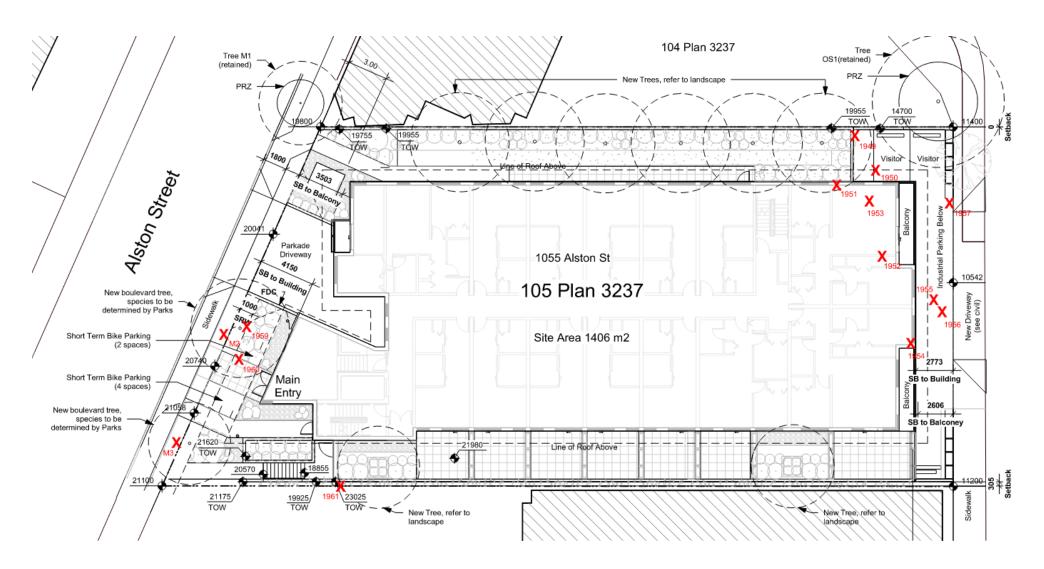
Public Facilities

- Existing Public School
- Proposed Park (approximate location)
- Community Centre

*Urban Place Designations are provided for information purposes only. Please refer to Map 2 and Figure 8 for designation information.



Site Plan



Tyee Road



Mech / Water 18.12 m² [101] 1 (A303) 2.70

Tyee Rd Floor Plan



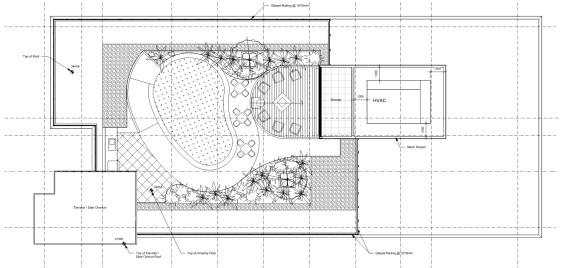
| Roof of Industrial Space Below | WC3

Parkade
Floor Plan





Floor Plan (Level 2 & Roof)





Elevations





Elevator / Stair Overrun Beyond 7 [ty-EE'] Material Board 1 4 7/8" Corrugated Metal Panel 5 Architectural Concrete 20 2 13 18 19

East Elevation

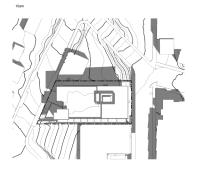


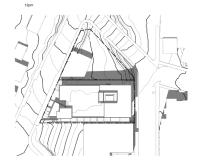
Elevator / Stair Ov 4 5 Architectural Concrete 2 13 18 19

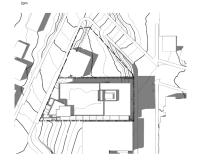
West Elevation

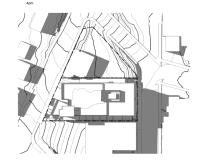


Summer Solstice



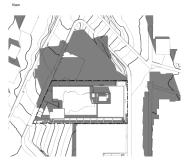


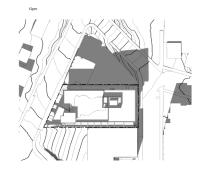


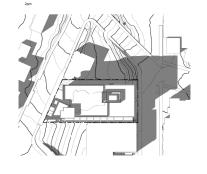


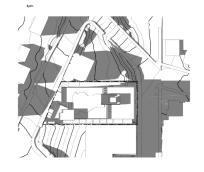
Shadow Study

Equinox



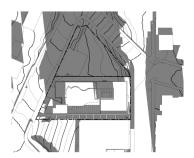


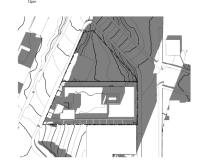


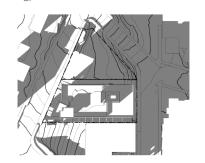


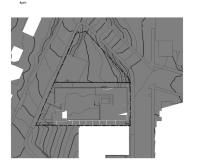
Winter Solstice





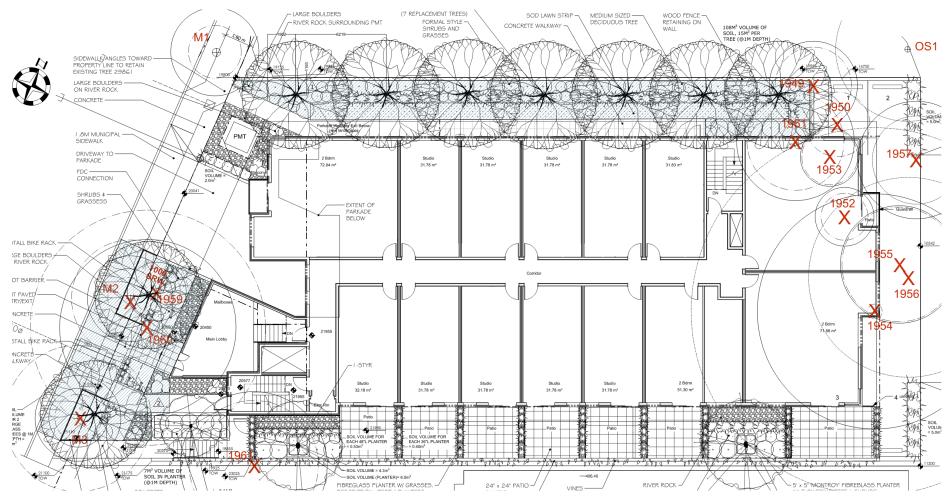








Landscape Plan





Streetscape



Alston Street View







Rendering

