

# Official Community Plan

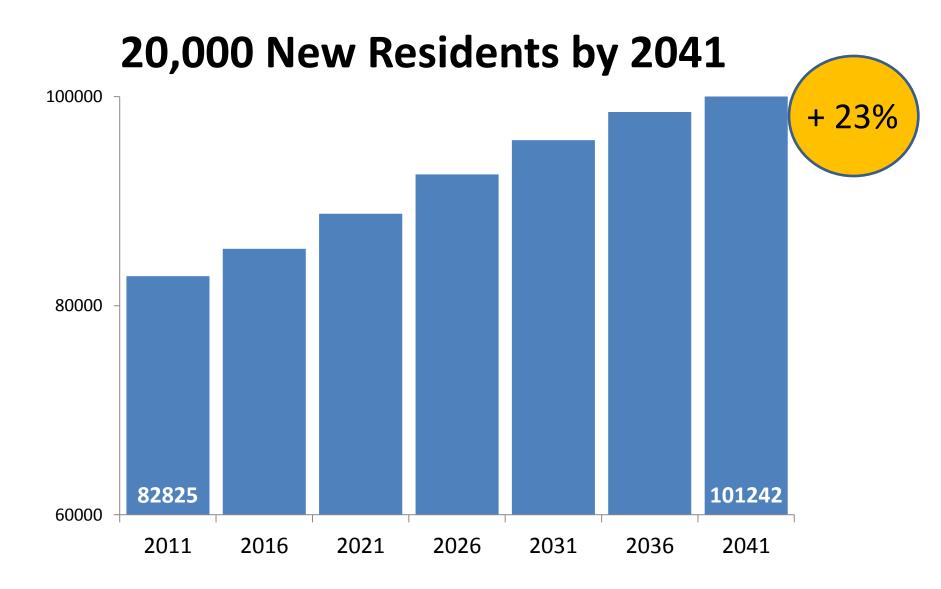
APRIL 2012



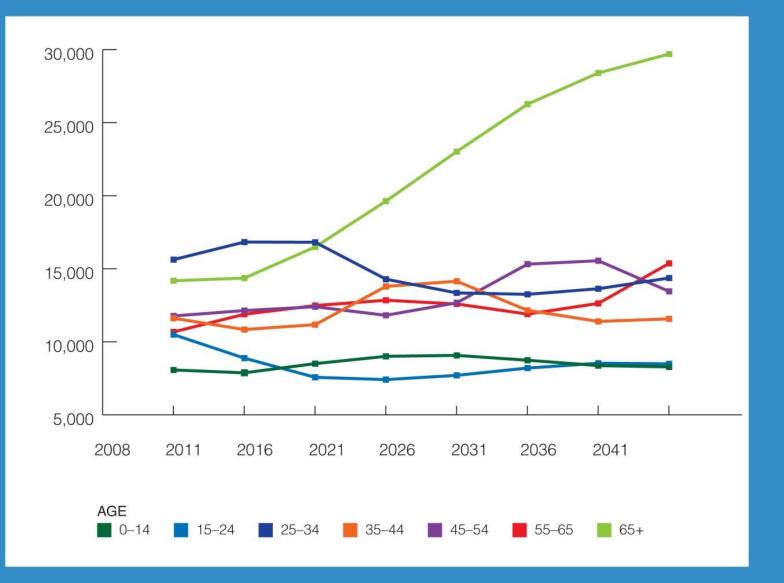
# **Purpose of an Official Community Plan**

- Directs growth and change of the city over the next 30 years
- Provides guidance to Council, staff, citizens and businesses
- Proactively responds to issues and opportunities

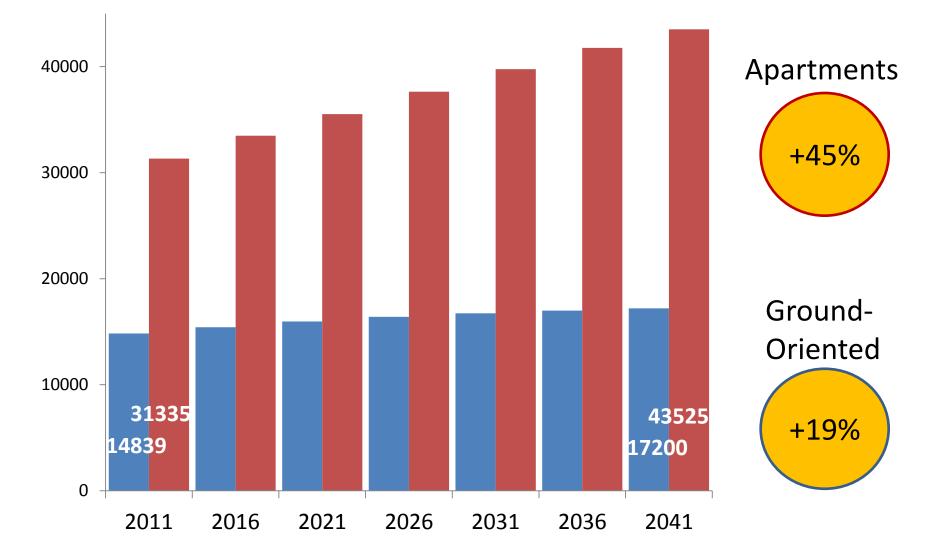




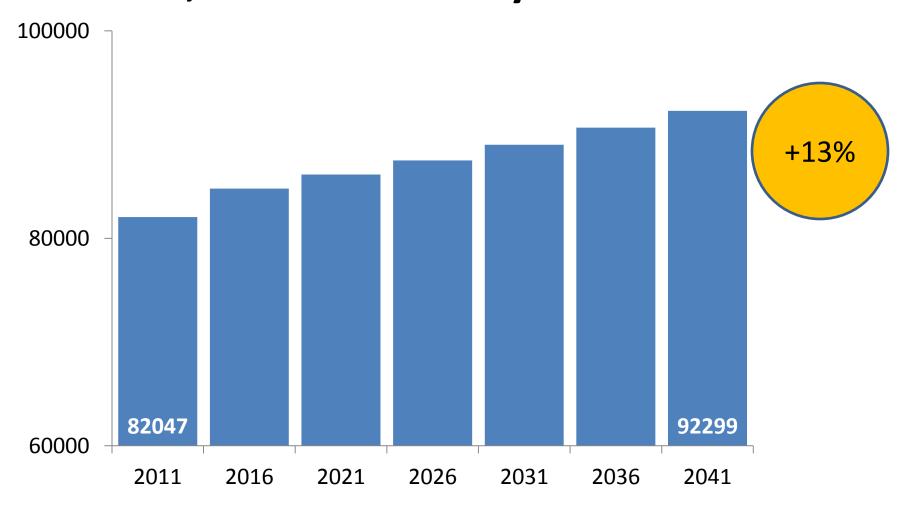
#### POPULATION PROJECTION TO 2041: CITY OF VICTORIA

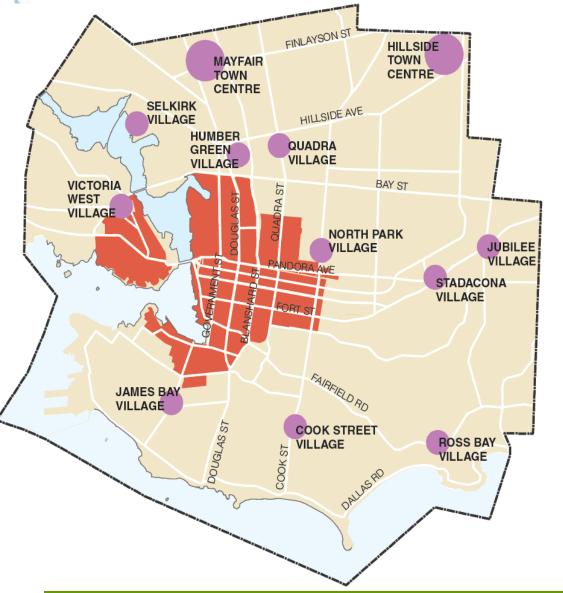



## **45% More Apartments**



## 10,000 New Jobs by 2041








#### Urban Core

- > 50% of population growth
- approximately
  10,000 new
  people by 2041
- Town Centres and Large Urban Villages (including areas within close walking distance) > 40% of population

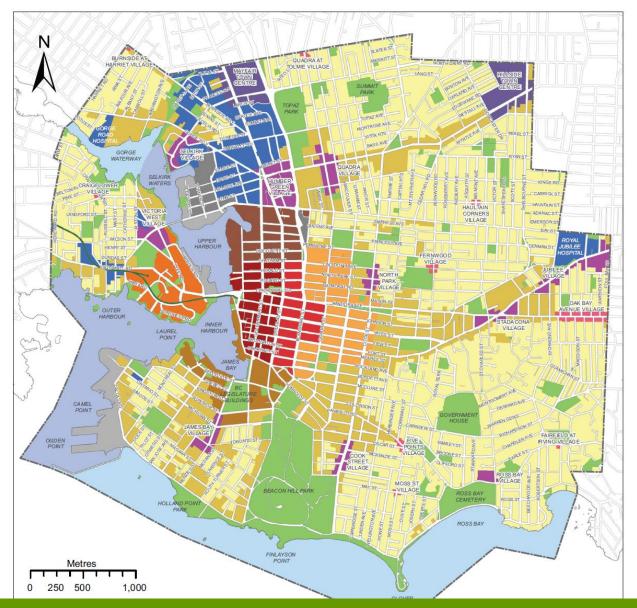
growth > approximately



#### Remainder of City

- > 10% of population growth
- approximately 2,000 new people by 2041

Residential growth focused downtown, town centres and large urban villages



### Urban Place Designations: built form, uses, height, character

















# Diversity of housing within neighbourhoods & across the city



Employment growth in focused geographic areas

# **OCP Directions: Economy**

- Strengthen core sectors and diversify
- Sustain local economic growth, and lift greater share of households out of poverty
- Keep downtown as the heart of the region
- Retain and enhance industrial lands
- Strengthen harbour as an economic gateway
- Explore green, advanced technology district for Rock Bay

# Back Pocket

The greatest relative growin would be the 25 percent growin projected

Figure 25

